



Water Supply Area
Tuakau and Port Waikato

GIS DEPARTMENT

Created By: Created For: Date Created: Projection: Datum: Revision No:

Page 1 of 7

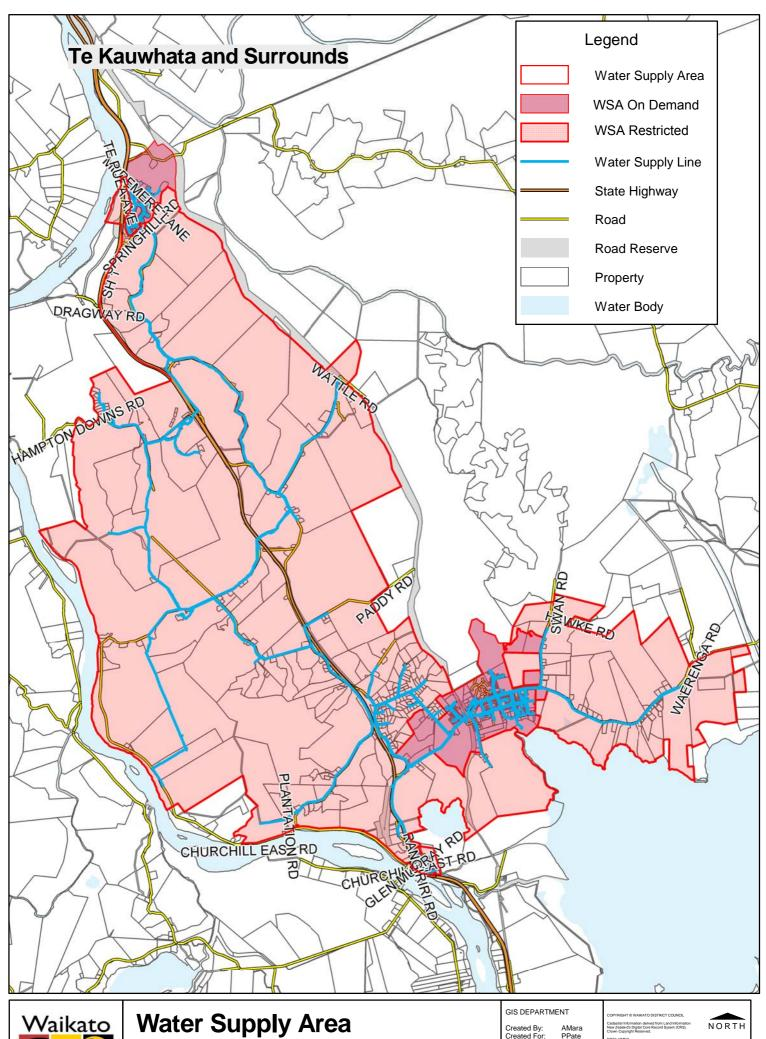
AMara
PPate
P23/04/2013
NZTM
2000
1.0HB12265

YRIGHT © WAIKATO DISTRICT COUNCIL sastal Information derived from Land Information Zealand's Digital Core Record Sysem (CRS). In Copyright Reserved.

SCLAIMER ease note that when using the CRS, the boundaries are proximate only and should not be used as evidence.

A4

NORTH



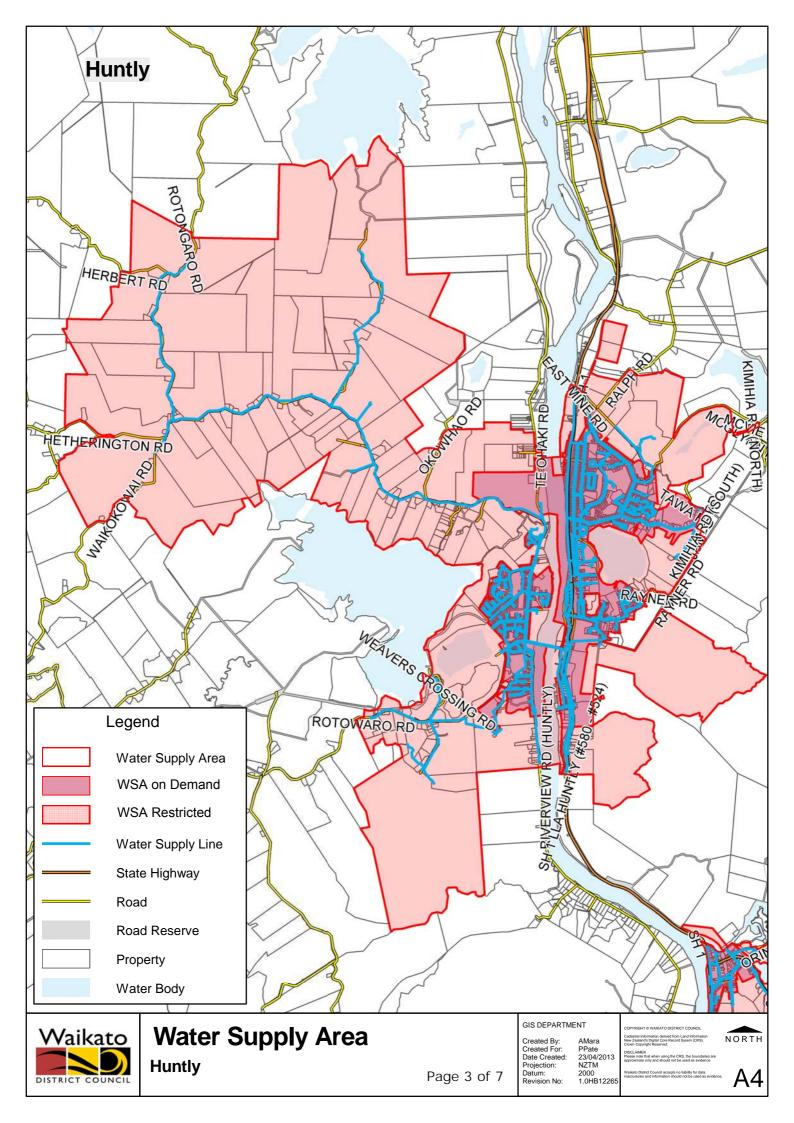


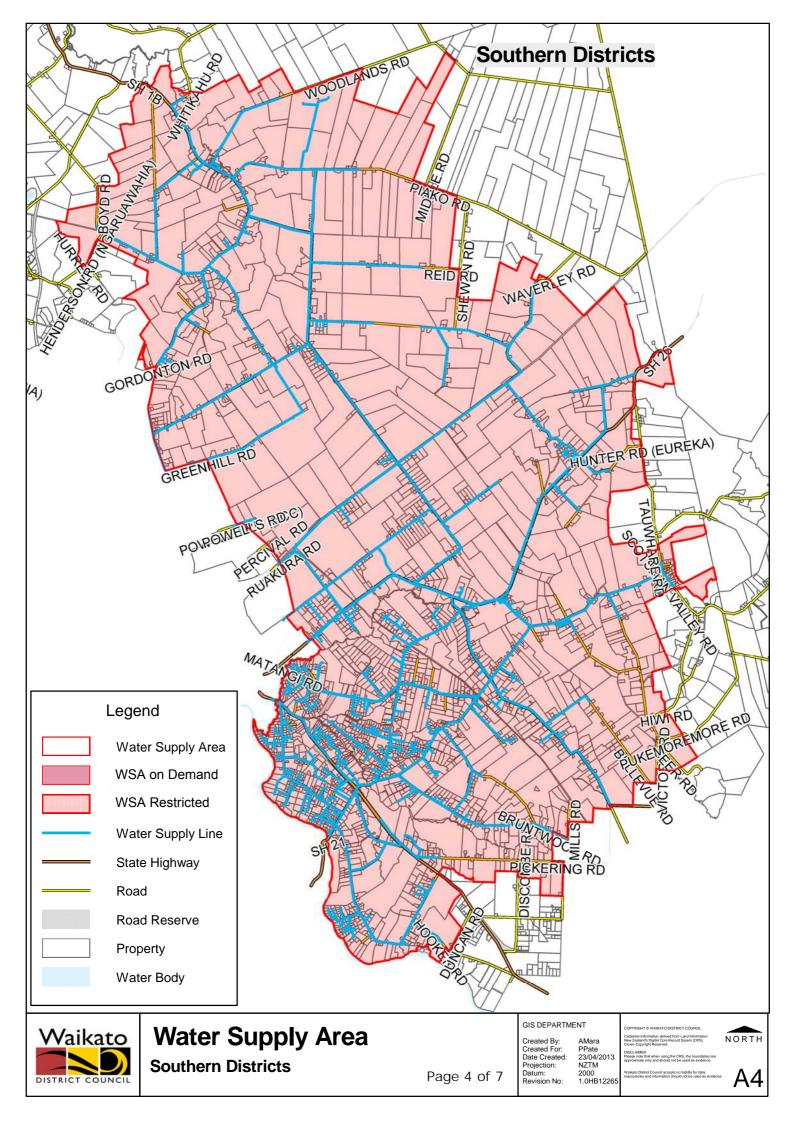
Te Kauwhata and Surrounds

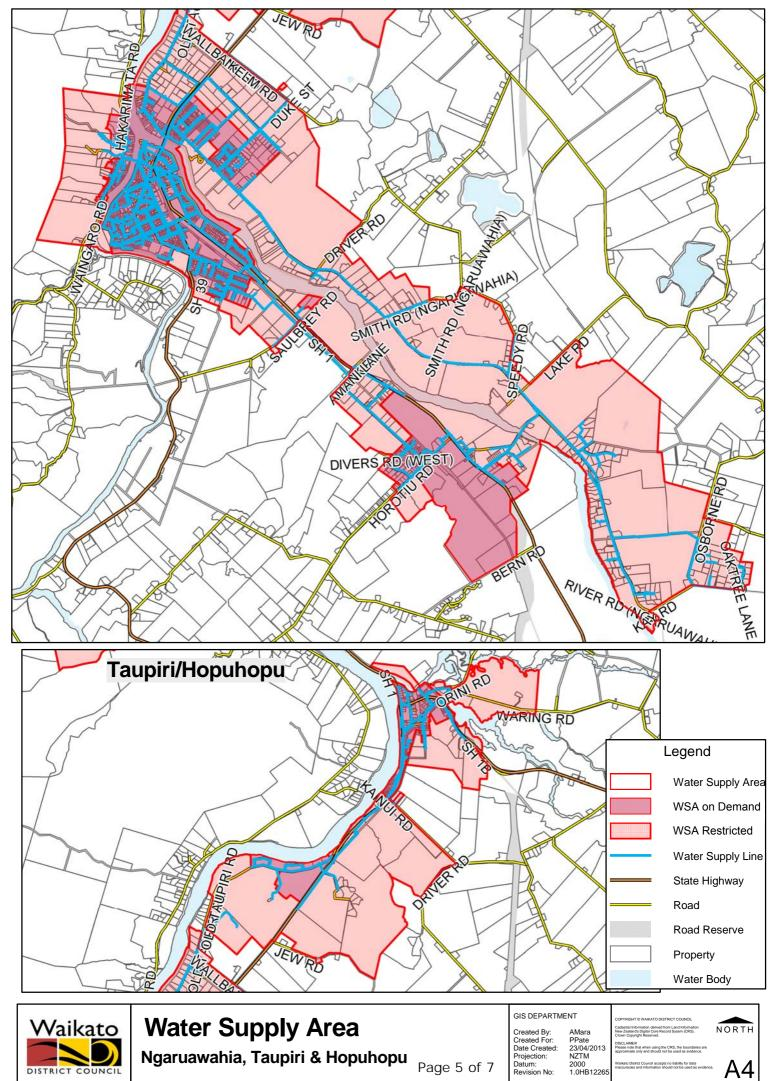
Page 2 of 7

Created By: Created For: Date Created: Projection: Datum: Revision No:

AMara PPate 23/04/2013 NZTM 2000 1.0HB12265





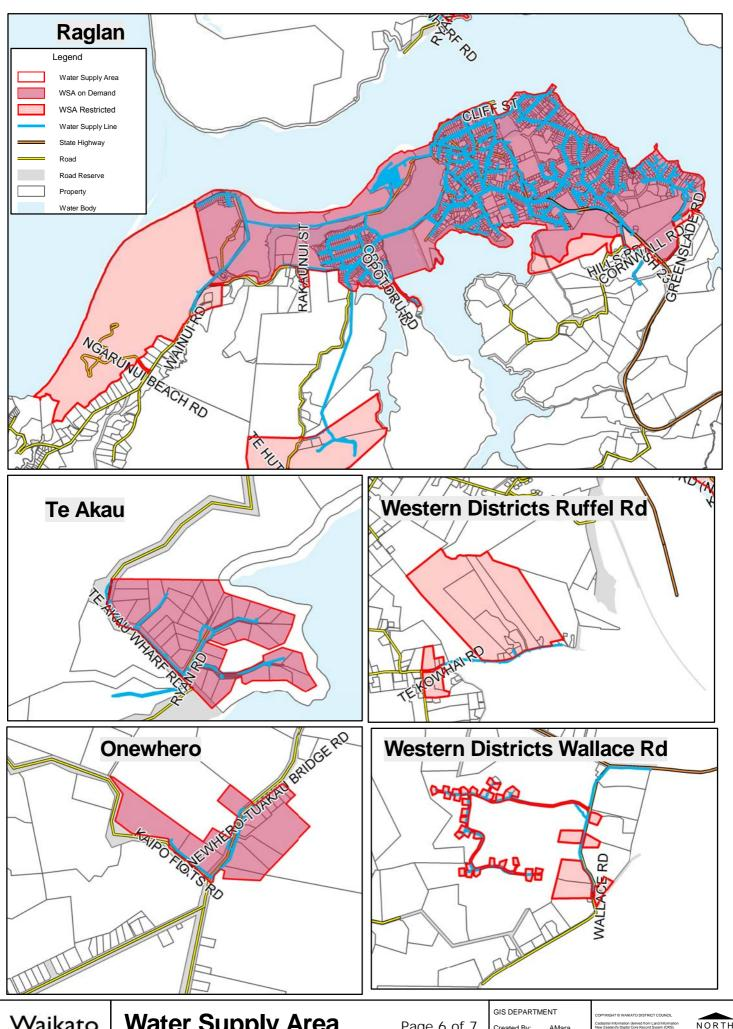




Ngaruawahia, Taupiri & Hopuhopu

Page 5 of 7







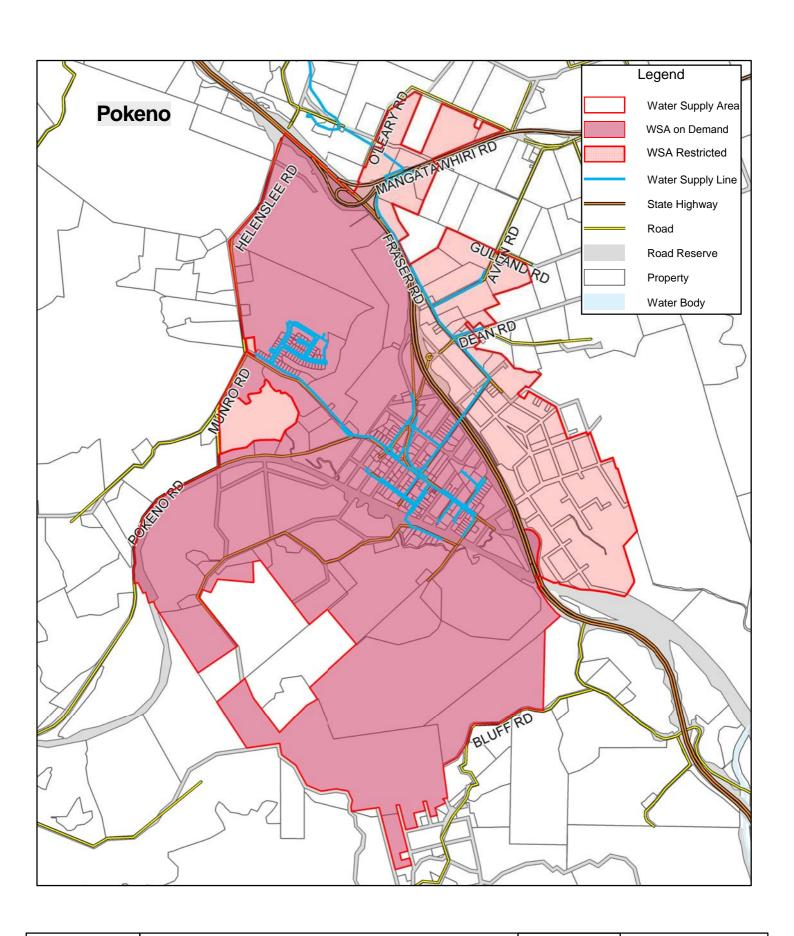
Water Supply Area

Page 6 of 7

Raglan, Te Akau, Western Districts & Onewhero

Created By: Created For: Date Created: Projection: Datum: Revision No:

AMara PPate 23/04/2013 NZTM 2000 1.0HB1226





Water Supply Area Pokeno

GIS DEPARTMENT

Created By: Created For: Date Created: Projection: Datum: Revision No:

AMara PPate 23/04/2013 NZTM 2000 1.0HB12265

NORTH

A4